

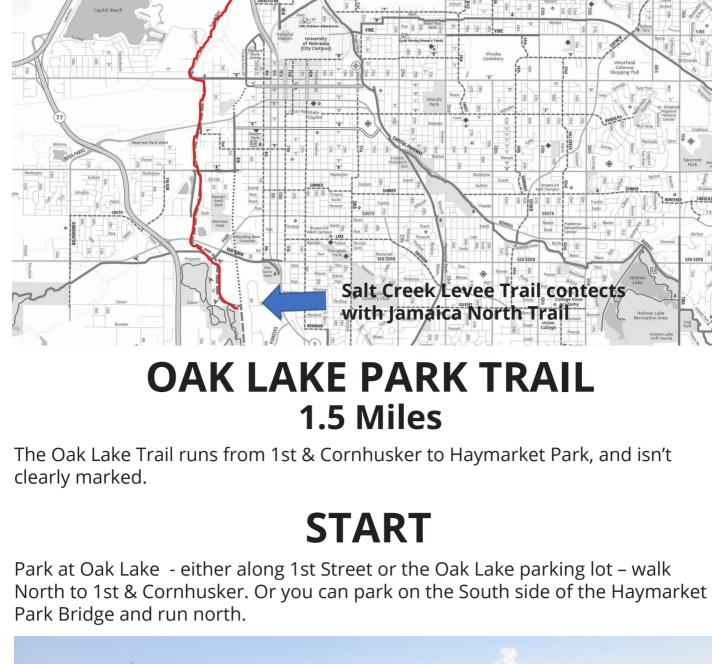
## Oak Lake Trail & Salt Creek Levee Trail **Oak Creek 1.5 Miles**

This month we're tackling two trails: Oak Lake and Salt Creek. This is a scenic tour of lakes, creeks, Haymarket Park and the North Bottoms. A portion of these trails are a little more difficult to navigate because they are not clearly marked. So,

should have no problems.

while enjoying the scenery just make sure to pay attention to the signs and you

Superior Street Oak Lake Park



Here's the view at 1st & Cornhusker, we are pointing south.

Charleston street sign (below). Go left.



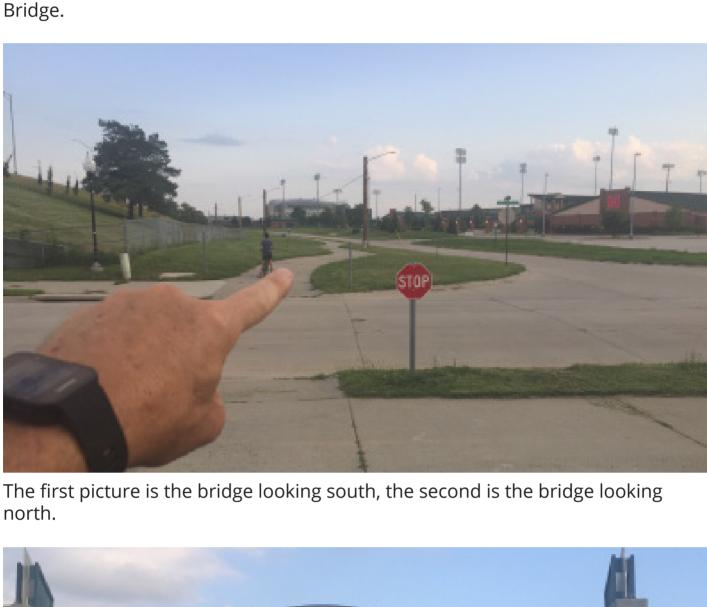
Follow this route until you see the North Bottoms neighborhood sign, then turn

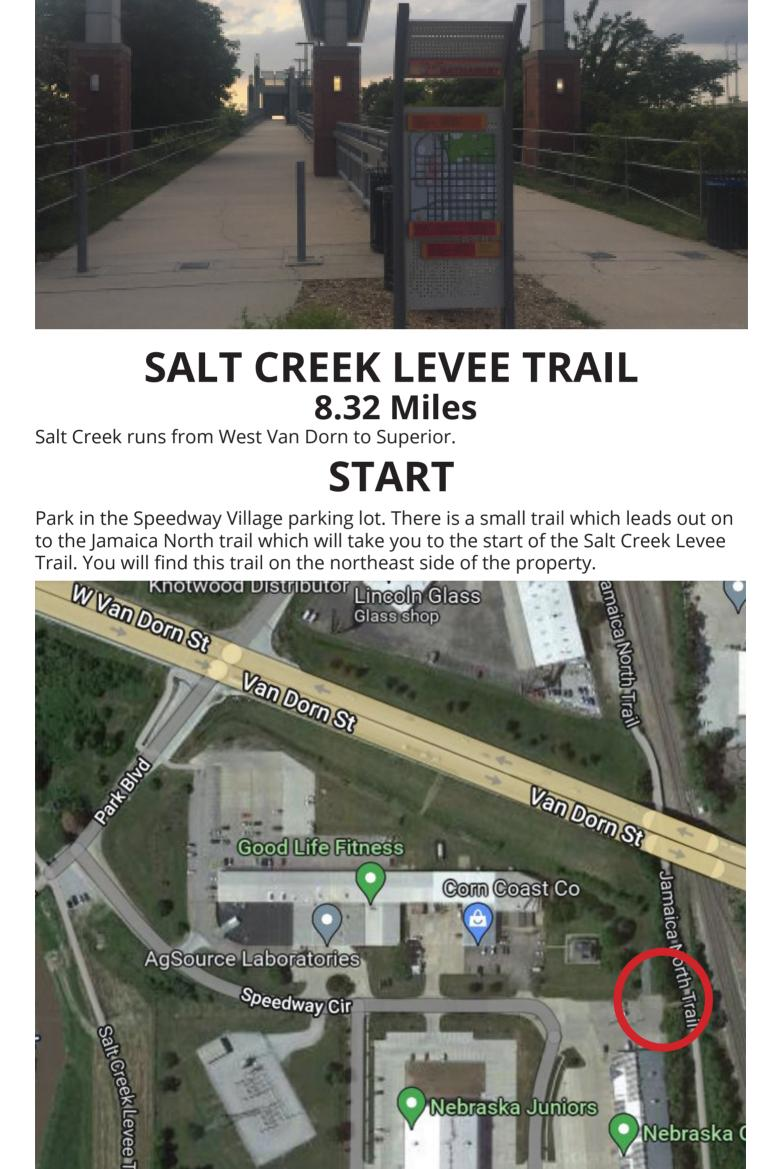
right and follow that trail until you come to the Haymarket Park bridge.

At the end of the Oak Lake Trail you may choose to cross the Haymarket Bridge

Here's where you take a right at the North Bottoms sign to get to Haymarket Park

(.21 miles). You can also start here and park on the south side of the bridge.

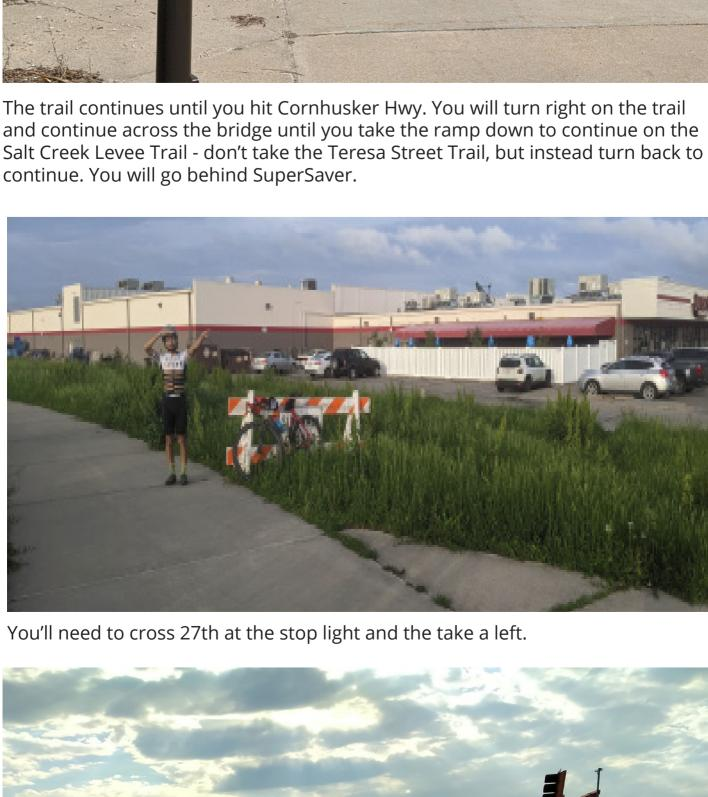




This is where Salt Creek intersects Jamaica North. You can start here, head north. Continue on to the Salt Creek Levee Trail through this intersection - make sure you don't follow the Bison Trail signs.

The trail goes under the railroad. This is a brand new section of trail installed in

the June of 2022.







**END** 

**THANK YOU** 

Stay safe, active & healthy. We look forward to seeing you on the trails!

Continue on the trail until you reach the Superior Street Trail.